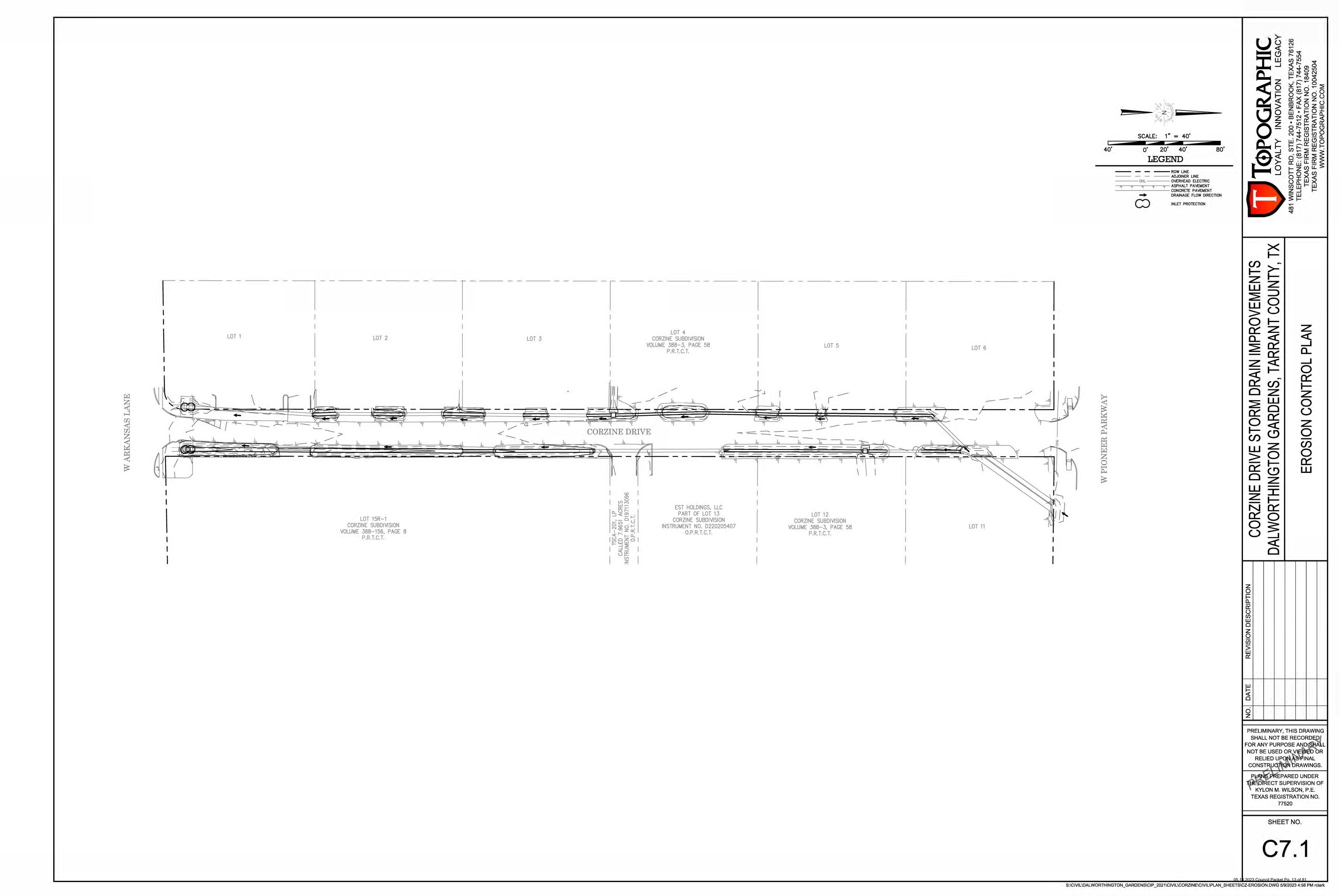
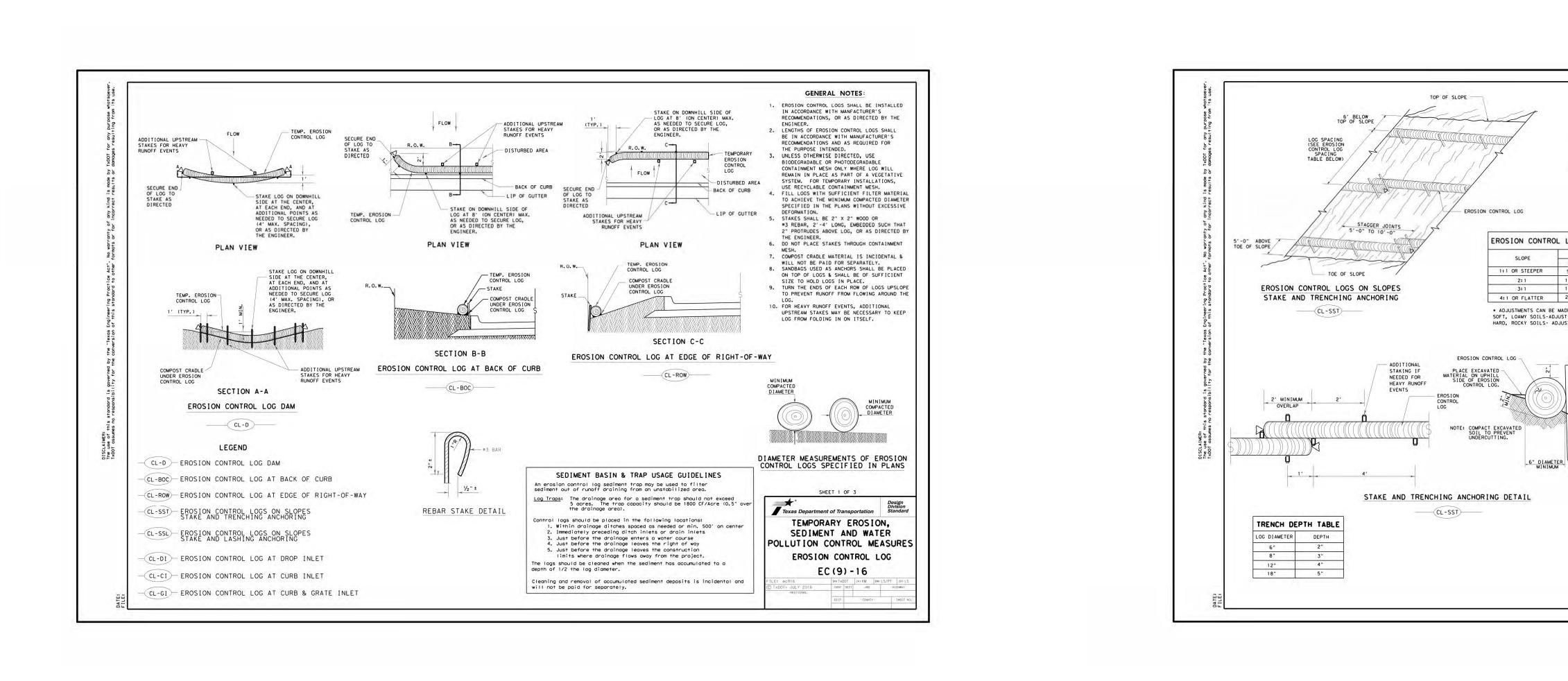
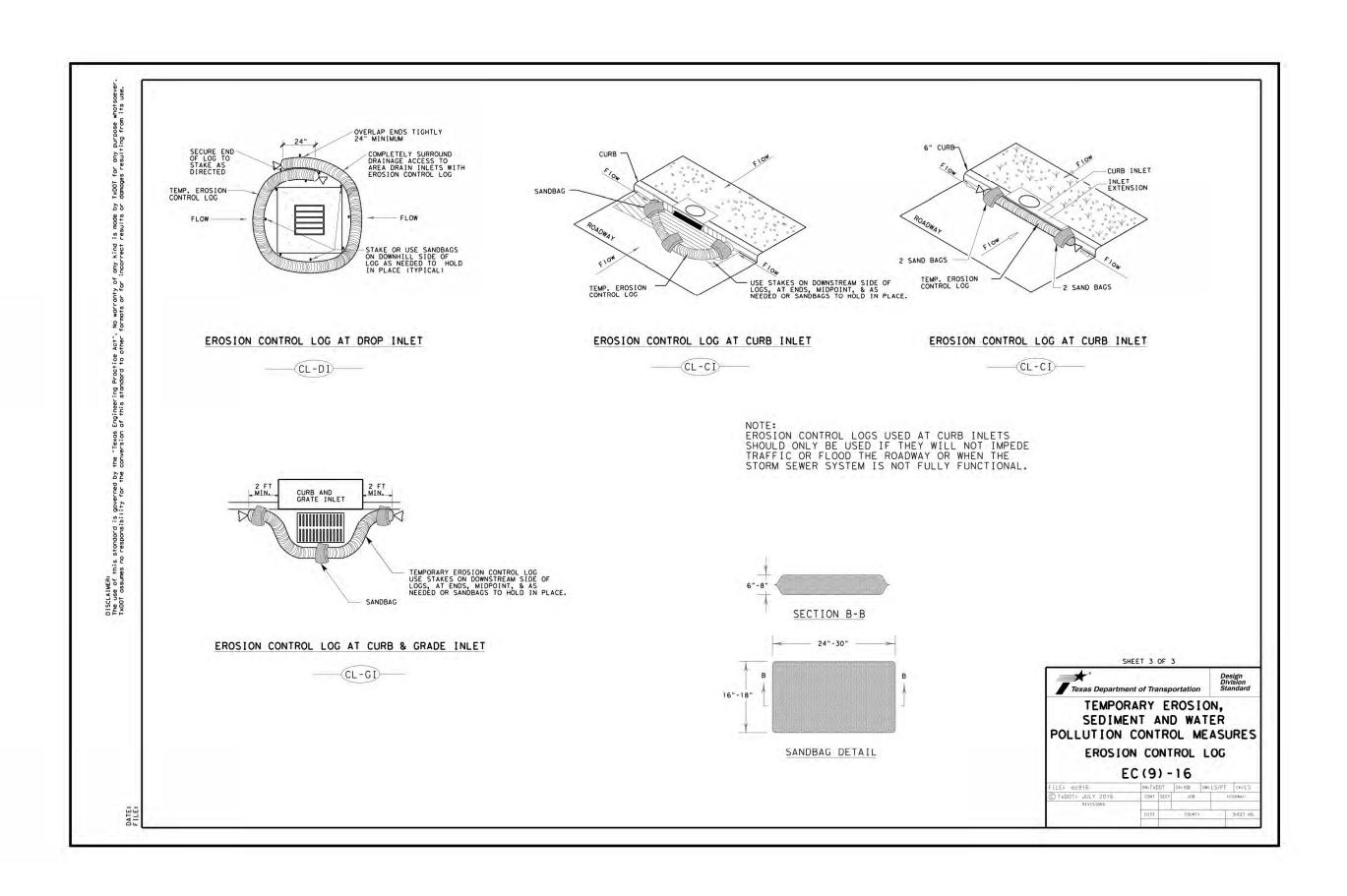
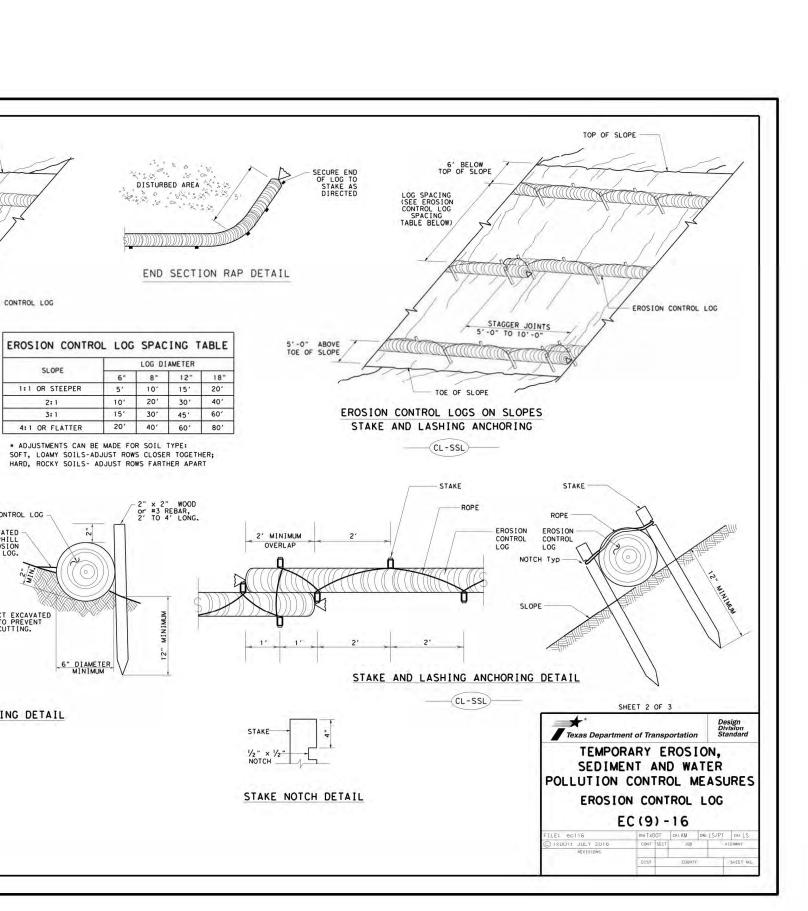


Image: Description of the second s					SCALE: 1" = 40'				80'	ABI WINSCOTT RD, STEL 200 BENBROOK, TEXAS 76126 LOYALTY INNOVATION LEGACY 481 WINSCOTT RD, STEL 200 • BENBROOK, TEXAS 76126 TELEPHONE: (817) 744-7554 TELEPHONE: (817) 744-7554 TEXAS FIRM REGISTRATION NO. 18409 TEXAS FIRM REGISTRATION NO. 10042504 WWW.TOPOGRAPHIC.COM		
								FILE SCALE CONTAL:1"=40' TICAL: 1"=4'		CORZINE DRIVE STORM DRAIN IMPROVEMENTS	DALWORTHINGTON GARDENS, TARRANT COUNTY, TX	STORM PLAN AND PROFILE
										REVISION DESCRIPTION		
										NO. DATE		
										PRELI SHAI FOR AN NOT B RE CONS PLAN THE DI KY TEX	L NOT BE IV PURPO E USED O LIED UPO TRUCTIO STRUCTIO NS PREPA RECT SUI LON M. WI	NO.









TOP OF SLOPE	TOPOGRAPHIC LOVALTY INNOVATION LEGACY	481 WINSCOTT RD, STE. 200 • BENBROOK, TEXAS 76126 TELEPHONE: (817) 744-7512 • FAX (817) 744-7554 TEXAS FIRM REGISTRATION NO. 18409 TEXAS FIRM REGISTRATION NO. 10042504 WWW.TOPOGRAPHIC.COM
LLOSS ON SLOPES HING ANCHORING LISSU STARE ROF BOF BOF BOF BOF BOF BOF BOF BOF BOF B	CORZINE DRIVE STORM DRAIN IMPROVEMENTS DALWORTHINGTON GARDENS, TARRANT COUNTY, TX	EROSION CONTROL DETAILS
	REVISION DESCRIPTION	
	SHALL NOT B FOR ANY PURP NOT BE USED RELIED UPO CONSTRUCTIO PLANS PREP THE DIRECT SU KYLON M. V TEXAS REGIS 77	THIS DRAWING E RECORDED OSE AND SHALL OR VIEWED OR DN AS FINAL DN DRAWINGS. ARED UNDER JPERVISION OF VILSON, P.E. STRATION NO. 520
05.1 S:\CIVIL\DALWORTHINGTON_GARDENS\CIP_2021\CIVIL\CORZINE\CIVIL\PLAN_SHEETS\	8.2023 Council Packet	

