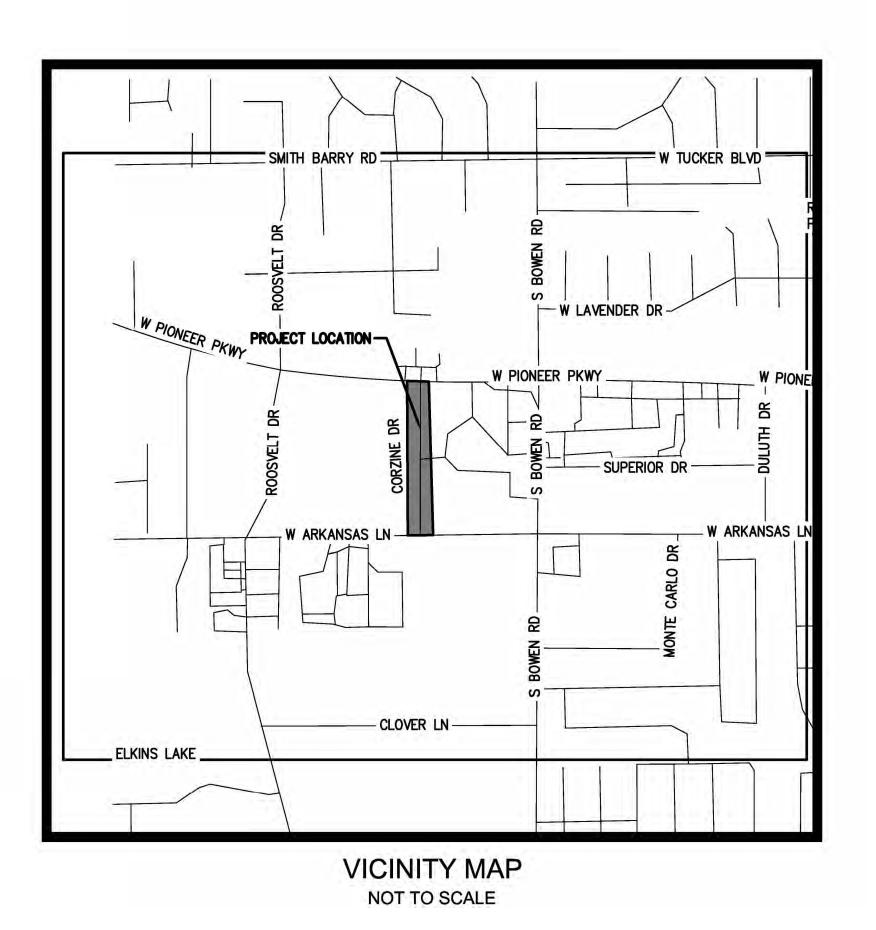
CIVIL CONSTRUCTION PLANS

FOR

CORZINE DRIVE STORM DRAIN IMPROVEMENTS



Sheet	List Table				
Sheet Number	Sheet Title				
C1.0	COVER SHEET				
C1.1	GENERAL NOTES & SITE MAP DEMOLITION PLAN PAVING PLAN				
C2.1					
C3.1					
C4.1	GRADING PLAN				
C4.2	GRADING PLAN				
C5.1	DRAINAGE AREA MAP				
C5.2	DRAINAGE CALCULATIONS				
C5.3	HYDRAULIC CALCULATIONS				
C6.1	STORM PLAN AND PROFILE				
C6.2	STORM PLAN AND PROFILE				
C6.3	STORM PLAN AND PROFILE				
C7.1	EROSION CONTROL PLAN				
C7.2	EROSION CONTROL DETAILS				
C8.1	GRATE INLET RISER & JUNCTION BOX DETAILS				
C8.2	4'X4' JUNCTION BOX DETAILS				
C8.3	SLOTTED DRAIN DETAIL				
C8.4	SLOTTED DRAIN DETAIL				

DALWORTHINGTON GARDENS, TX TARRANT COUNTY

PERMIT SET MAY 2023

ENGINEER/SURVEYOR:

TOPOGRAPHIC, INC. 481 WINSCOTT RD, STE. 200. BENBROOK, TEXAS 76126 CONTACT: KYLON M. WILSON, P.E. PHONE: 817-744-7512

GARY PARKER PUBLIC WORKS DIRECTOR CITY OF DALWORTHINGTON 2600 ROOSEVELT DRIVE GPARKER@CITYOFDWG.NET

OWNER:



481 WINSCOTT RD, STE. 200 • BENBROOK, TEXAS 76126 TELEPHONE: (817) 744-7512 • FAX (817) 744-7554 TEXAS FIRM REGISTRATION NO. 18409 **TEXAS FIRM REGISTRATION NO. 10042504** WWW.TOPOGRAPHIC.COM

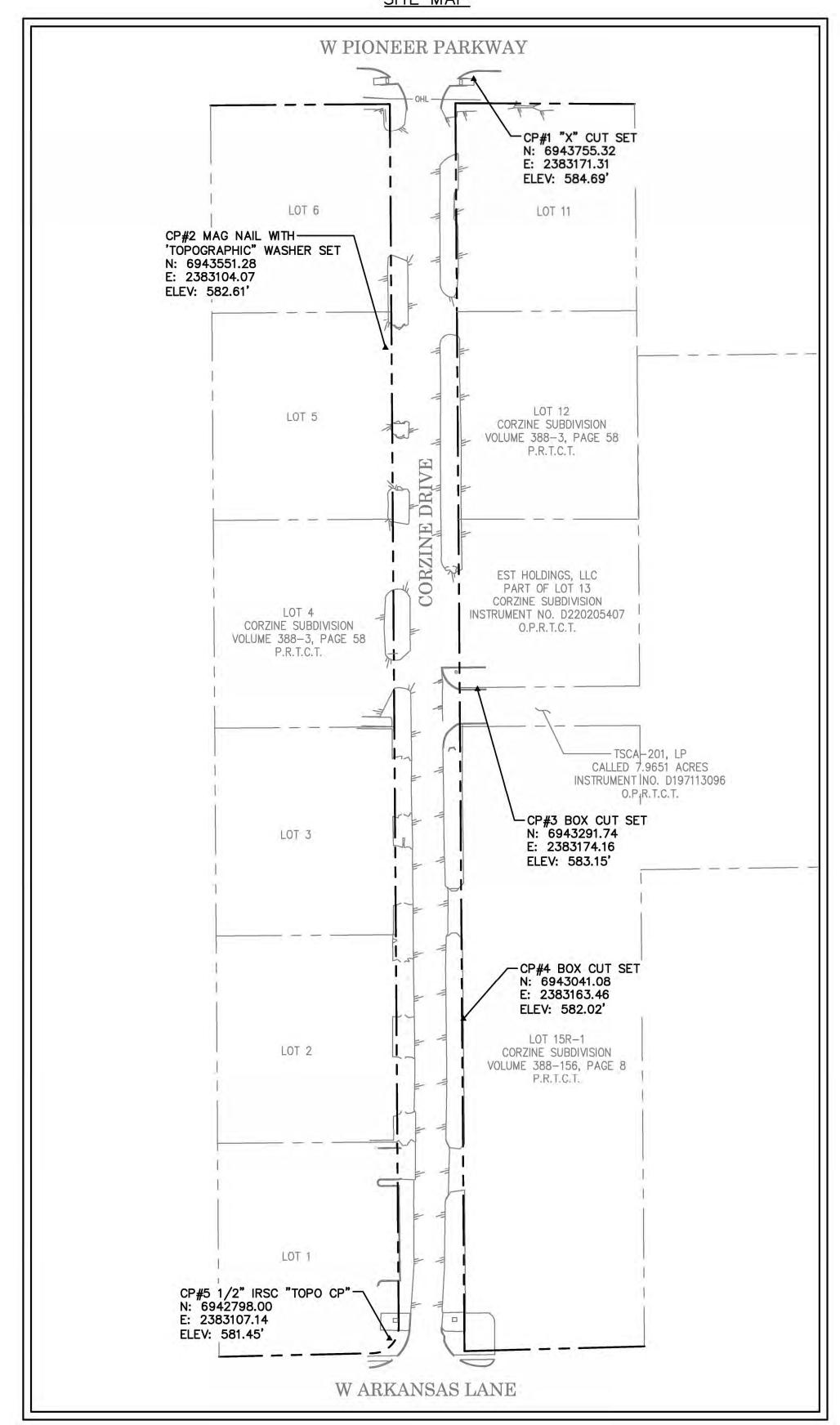
DRIVE STORM DRAIN IMPROVEMENTS CORZINE

DAL

RELIED UPON AS FINAL

PLANS PREPARED UNDER THE DIRECT SUPERVISION OF KYLON M. WILSON, P.E. **TEXAS REGISTRATION NO** 77520

SHEET NO.



GENERAL NOTES:

- 1. THE EXISTING UTILITIES ARE SHOWN FOR REFERENCE ONLY. THEIR LOCATIONS ARE APPROXIMATE AND NOT TO BE CONSIDERED AS ACCURATE NOR ALL INCLUSIVE. THE CONTRACTOR SHALL VERIFY THE LOCATION OF ALL UTILITIES PRIOR TO CONSTRUCTION.
- 2. FOR UTILITY LINE LOCATIONS, CALL DIGTESS (TEXAS811).
- 3. THE CONTRACTOR SHALL BE RESPONSIBLE FOR REPAIRING ANY DAMAGED EXISTING UTILITIES AT HIS EXPENSE.
- 4. CONSTRUCTION STAKING SHALL BE THE RESPONSIBILITY OF THE CONTRACTOR. CONTROL POINTS ARE FURNISHED FOR THE CONTRACTOR'S USE TO STAKE THE PROPOSED IMPROVEMENTS. HE SHALL BE RESPONSIBLE FOR PROTECTING THESE POINTS AND TRANSFERRING THEM TO AN AREA OUTSIDE OF THE CONSTRUCTION LIMITS IF NECESSARY.
- 5. SOME SUGGESTED EROSION CONTROL MEASURES ARE SHOWN ON THESE PLANS. HOWEVER, THE CONTRACTOR IS RESPONSIBLE FOR PROVIDING A STORM WATER POLLUTION PREVENTION PLAN AND SUBMITTING ALL REQUIRED TPDES DOCUMENTATION, INCLUDING N.O.I. AND N.O.T. FORMS, AND MEETING ALL REQUIREMENTS OF THE TCEQ REGULATIONS.
- 6. EXCESS EXCAVATED MATERIAL SHALL BE SPREAD ON SITE AT THE DIRECTION OF THE OWNER/ENGINEER. LARGE ROCKS (3" & LARGER) SHALL BE HAULED OFF SITE AT THE CONTRACTOR'S EXPENSE.
- 7. THE CONTRACTOR SHALL RETURN ALL EXCAVATED AREAS, FENCES, UTILITIES, PAVED AREAS, ETC., TO THEIR PRECONSTRUCTION CONDITION OR BETTER. THIS WORK SHALL BE CONSIDERED INCIDENTAL AND NOT A SEPARATE BID ITEM, UNLESS OTHERWISE SHOWN ON THE BID SCHEDULE.
- 8. THE CONTRACTOR SHALL MAINTAIN ADEQUATE DRAINAGE AT ALL TIMES AND SHALL BE RESPONSIBLE FOR ALL STORM WATER CONTROL, PUMPING, AND DEWATERING NECESSARY FOR THE CONSTRUCTION OF THIS PROJECT. THIS WORK SHALL BE CONSIDERED INCIDENTAL AND NOT A SEPARATE PAY ITEM.
- 9. ALL DIMENSIONS ARE TO EDGE OF PAVEMENT AND CENTER OF PIPE UNLESS OTHERWISE NOTED.
- 10. THE CONTRACTOR SHALL MAINTAIN A 2' SEPARATION DISTANCE BETWEEN WATER LINES AND STORM DRAINS.
- 11. ALL VALVE BOXES AND CLEAN OUTS OR OTHER APPURTENANCES REMAINING WITHIN THE CONSTRUCTION AREA SHALL BE ADJUSTED FLUSH WITH THE PROPOSED GRADE.
- 12. THE CONTRACTOR SHALL BE RESPONSIBLE FOR SEEDING AND ESTABLISHING GRASS IN THE AREAS OF DISTURBED SOIL. HYDROMULCHING OR SODDING MAY BE SUBSTITUTED FOR SEEDING, AT NO ADDITIONAL COST, AT THE CONTRACTOR'S OPTION.

UTILITY CONTACTS:

THE LOCATION AND DIMENSIONS OF EXISTING UTILITIES SHOWN ON THE PLANS ARE APPROXIMATE. IT IS THE CONTRACTOR'S RESPONSIBILITY TO VERIFY LOCATION, DEPTH, AND DIMENSION OF EXISTING UTILITIES PRIOR TO CONSTRUCTION.

ONCOR	888-222-8045
ATMOS ENERGY (EMERGENCY)	1-866-322-8667
AT&T	817-709-9529
TEXAS ONE CALL (CALL BEFORE YOU DIG!)48 HOURS PRIOR TO CONSTRUCTION	811

BENCHMARKS:

CP#1 "X" CUT SET N: 6943755.32

E: 2383171.31 ELEV: 584.69'

CP#2 MAG NAIL WITH 'TOPOGRAPHIC" WASHER SET N: 6943551.28

E: 2383104.07 ELEV: 582.61'

CP#3 BOX CUT SET N: 6943291.74

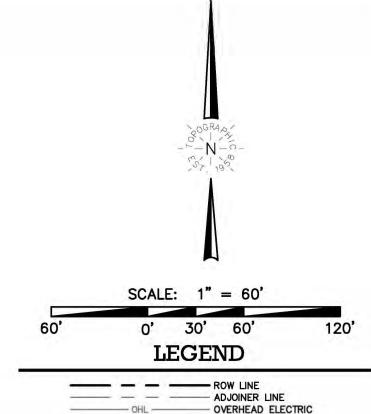
E: 2383174.16 ELEV: 583.15'

CP#4 BOX CUT SET N: 6943041.08

E: 2383163.46 ELEV: 582.02'

CP#5 1/2" IRSC "TOPO CP"

N: 6942798.00 E: 2383107.14 ELEV: 581.45'



ASPHALT PAVEMENT
CONCRETE PAVEMENT

TOYALTY LOYALTY

CORZINE DRIVE STORM DRAIN IMPROVEMENTS DALWORTHINGTON GARDENS, TARRANT COUNTY,

REVISION DESCRIPTION							
DATE							
O							
PR	FLIN	AINA	RY	THIS	S DR	Δ\/	

PRELIMINARY, THIS DRAWING
SHALL NOT BE RECORDED
FOR ANY PURPOSE AND SHALL
NOT BE USED OR VIEWED OR
RELIED UPON AS FINAL
CONSTRUCTION DRAWINGS.

PLANS PREPARED UNDER
THE DIRECT SUPERVISION OF

TEXAS REGISTRATION NO. 77520

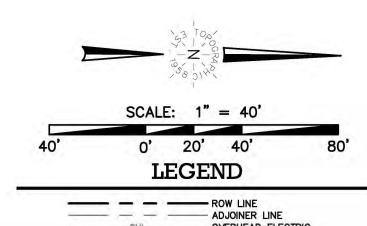
KYLON M. WILSON, P.E.

Last to the same

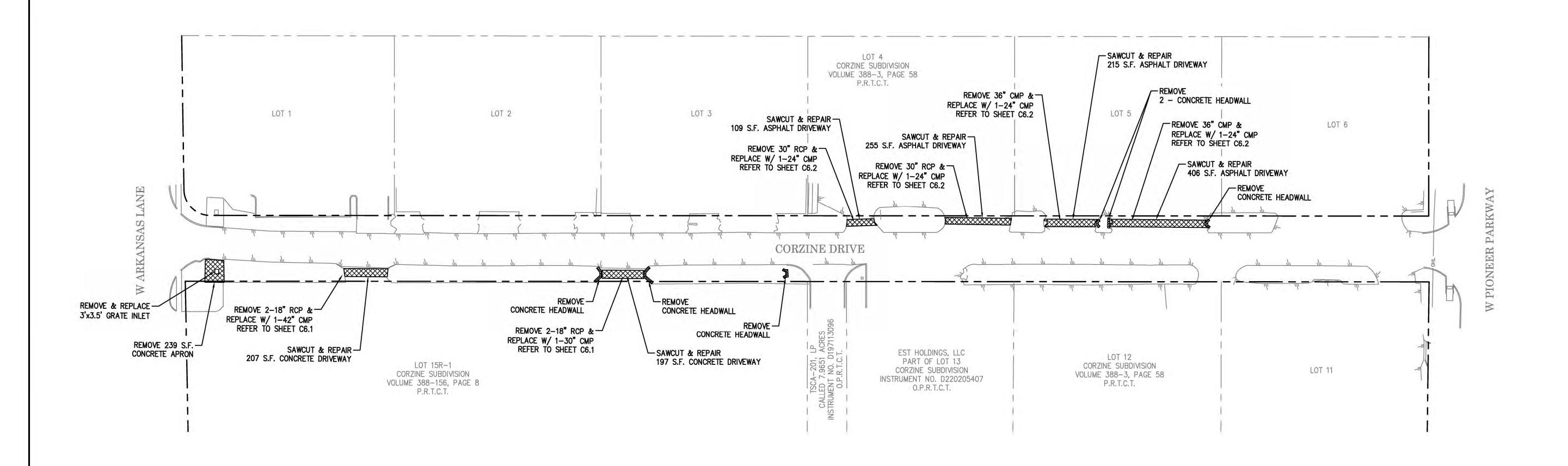
SHEET NO.

C1.1

05. 8.2023 Council Packet Pg. 2 of 81
S;\CIVIL\DALWORTHINGTON_GARDENS\CIP_2021\CIVIL\CORZINE\CIVIL\PLAN_SHEETS\CZ-GENERAL NOTES.DWG 5/9/2023 4:55 PM rclark



ROW LINE
ADJOINER LINE
OHL
OHL
OVERHEAD ELECTRIC ASPHALT PAVEMENT
CONCRETE PAVEMENT DEMOLITION AREA



CORZINE DRIVE STORM DRAIN IMPROVEMENTS DALWORTHINGTON GARDENS, TARRANT COUNTY,

PLAN

DEMOLITION

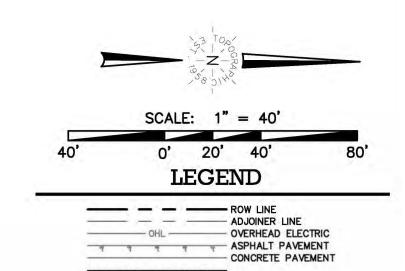
PRELIMINARY, THIS DRAWING
SHALL NOT BE RECORDED
FOR ANY PURPOSE AND SHALL
NOT BE USED OR VIEWED OR
RELIED UPON AS FINAL
CONSTRUCTION DRAWINGS.

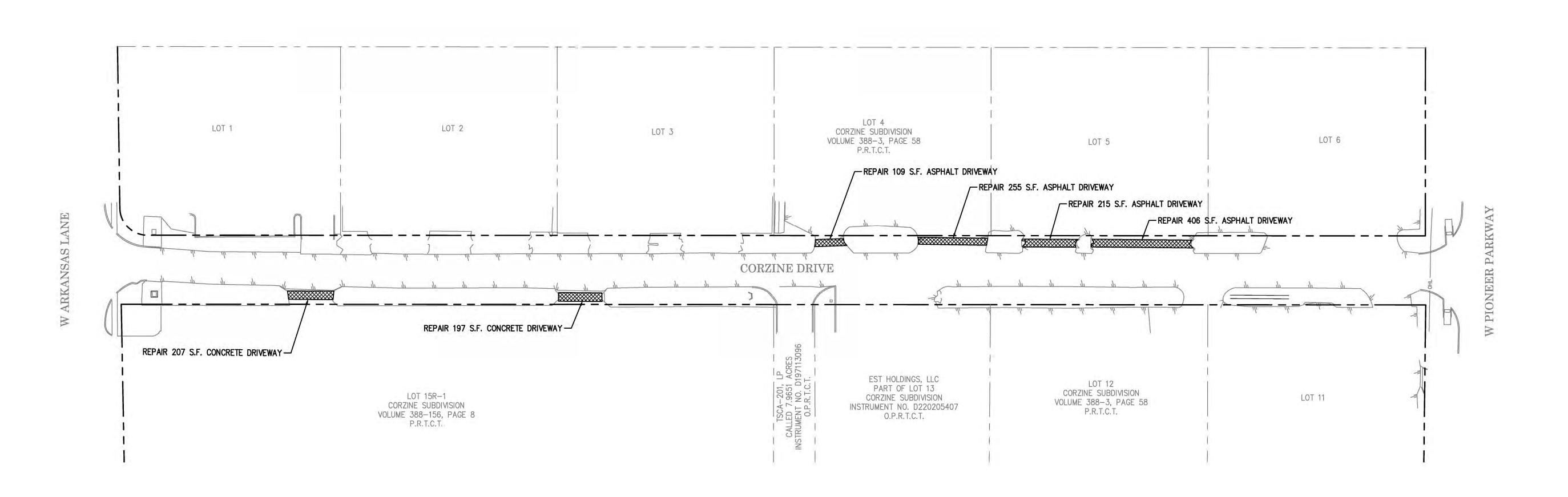
PLANS PREPARED UNDER
THE DIRECT SUPERVISION OF
KYLON M. WILSON, P.E.

TEXAS REGISTRATION NO. 77520

SHEET NO.

S:\CIVIL\DALWORTHINGTON_GARDENS\CIP_2021\CIVIL\CORZINE\CIVIL\PLAN_SHEETS\CZ-DEMOLITION.DWG 5/9/2023 4:55 PM rclark





CORZINE DRIVE STORM DRAIN IMPROVEMENTS DALWORTHINGTON GARDENS, TARRANT COUNTY,

PAVING PLAN

NO. DATE REVISION DESCRIPTION


PRELIMINARY, THIS DRAWING
SHALL NOT BE RECORDED
FOR ANY PURPOSE AND SHALL
NOT BE USED OR VIEWED OR
RELIED UPON AS FINAL
CONSTRUCTION DRAWINGS.

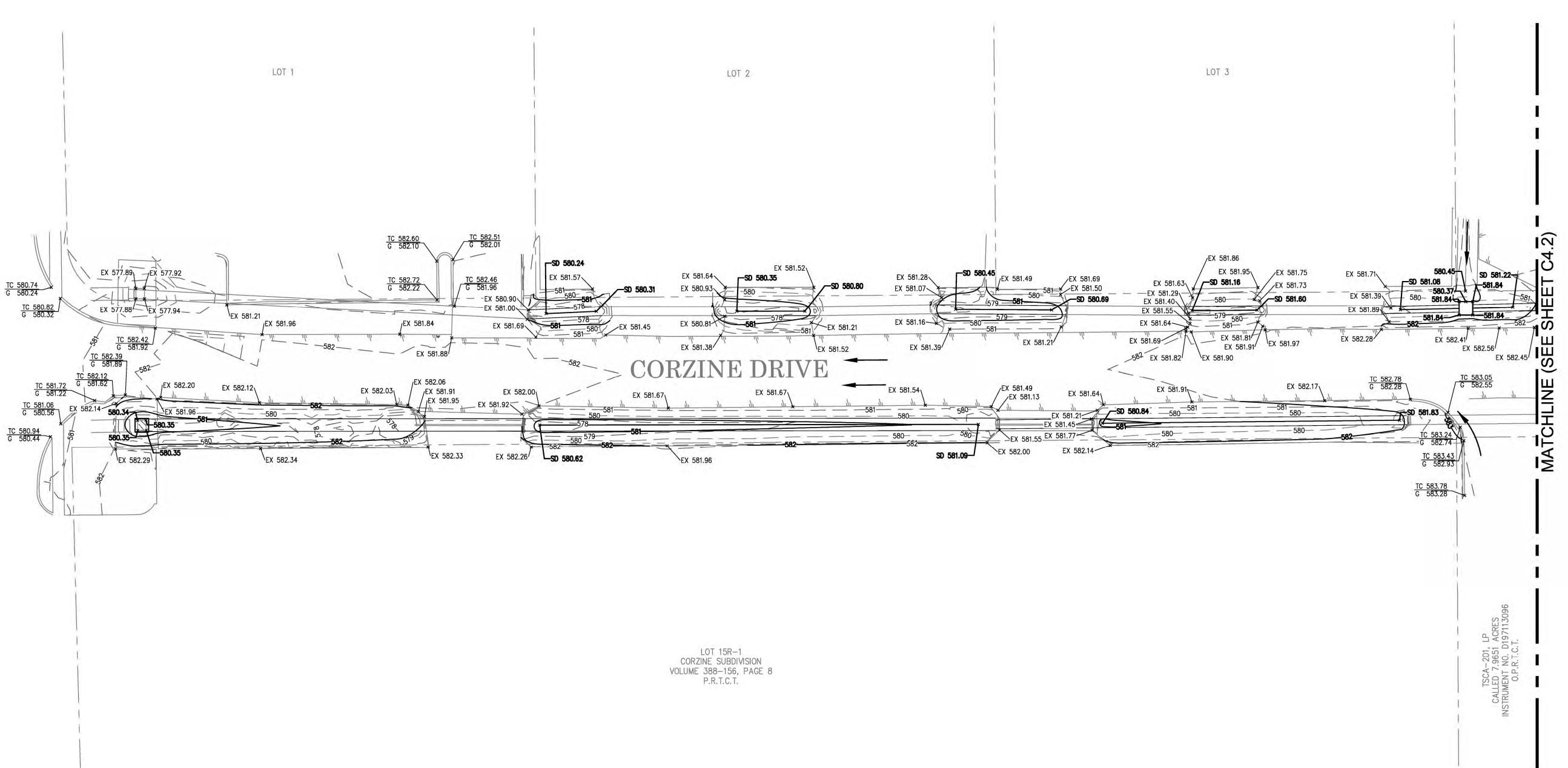
PLANS PREPARED UNDER
THE DIRECT SUPERVISION OF
KYLON M. WILSON, P.E.
TEXAS REGISTRATION NO.

77520 SHEET NO.

C3 1

S:\CIVIL\DALWORTHINGTON_GARDENS\CIP_2021\CIVIL\CORZINE\CIVIL\PLAN_SHEETS\CZ-PAVING.DWG 5/9/2023 4:55 PM rclark





CORZINE DRIVE STORM DRAIN IMPROVEMENTS DALWORTHINGTON GARDENS, TARRANT COUNTY, GRADING PLAN

NO. DATE REVISION DESCRIPTION

PRELIMINARY, THIS DRAWING
SHALL NOT BE RECORDED
FOR ANY PURPOSE AND SHALL
NOT BE USED OR VIEWED OR
RELIED UPON AS FINAL
CONSTRUCTION DRAWINGS.


PLANS PREPARED UNDER
THE DIRECT SUPERVISION OF
KYLON M. WILSON, P.E.
TEXAS REGISTRATION NO.

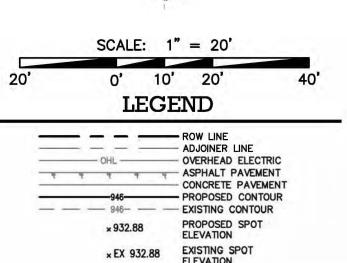
77520

SHEET NO.

C4.

S:\CIVIL\DALWORTHINGTON_GARDENS\CIP_2021\CIVIL\CORZINE\CIVIL\PLAN_SHEETS\CZ-GRADING.DWG 5/9/2023 4:56 PM rclark



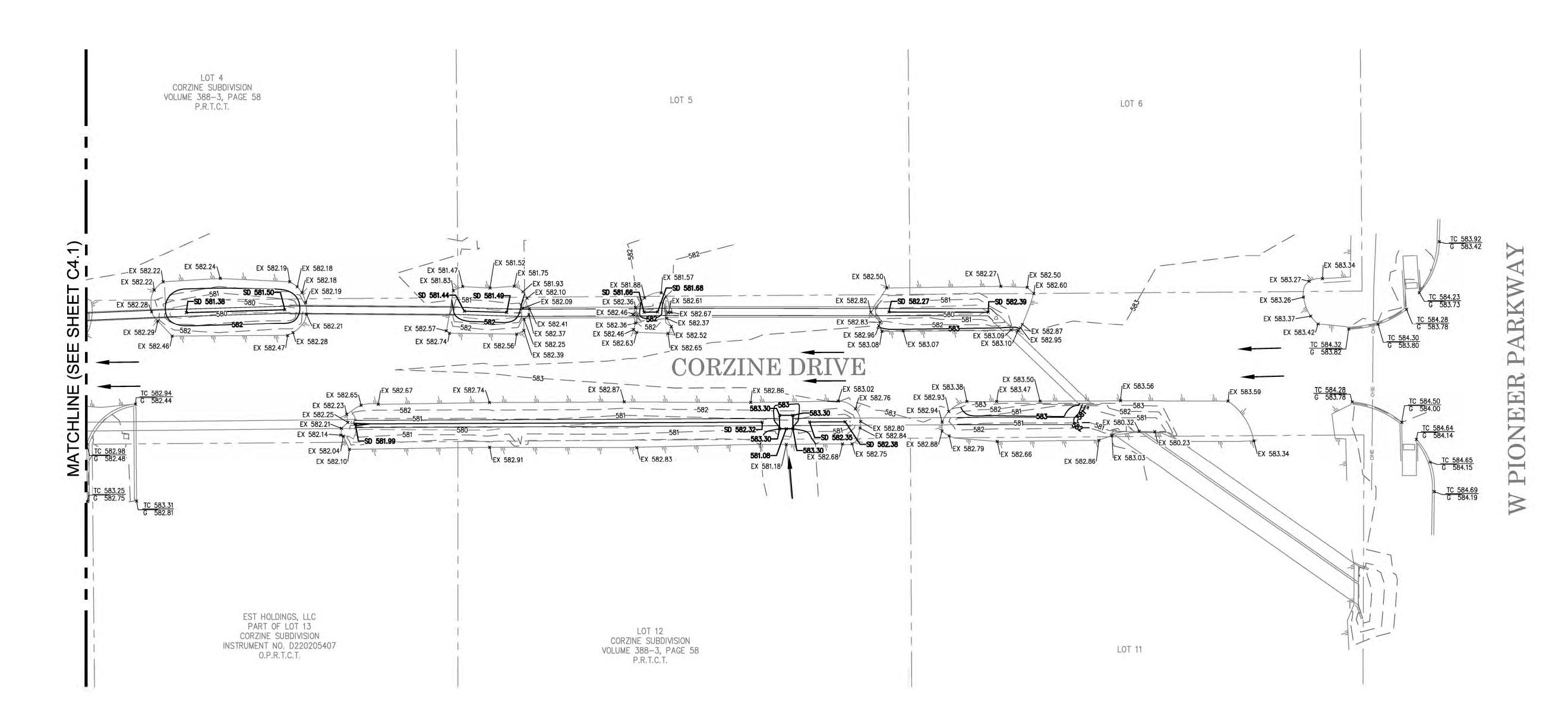


ELEVATION

× EX 932.88 EXISTING SPOT ELEVATION

TC 930.0 EXISTING TOP OF CURB AND GUTTER ELEVATION

× SD 932.88 PROPOSED SLOTTED DRAIN ELEVATION



CORZINE DRIVE STORM DRAIN IMPROVEMENTS DALWORTHINGTON GARDENS, TARRANT COUNTY,

GRADING

PRELIMINARY, THIS DRAWING PRELIMINARY, THIS DRAWING
SHALL NOT BE RECORDED
FOR ANY PURPOSE AND SHALL
NOT BE USED OR VIEWED OR
RELIED UPON AS FINAL
CONSTRUCTION DRAWINGS.

PLANS PREPARED UNDER
THE DIRECT SUPERVISION OF
KYLON M. WILSON, P.E.
TEXAS REGISTRATION NO.

77520

SHEET NO.

S:\CIVIL\DALWORTHINGTON_GARDENS\CIP_2021\CIVIL\CORZINE\CIVIL\PLAN_SHEETS\CZ-GRADING.DWG 5/9/2023 4:56 PM rclark